## **Overview**

An artesian well is a well that has been drilled into a rock formation that contains water confined under pressure (an artesian aquifer; Figure 1). An abandoned artesian well is one that has no present or future beneficial use. It also may:

- Not have a properly functioning valve or flow control
- Not meet current well construction standards
- Be discharging salt water into a drinking water aquifer

Free-flowing abandoned artesian wells can potentially waste many millions of gallons per day of our water resource. Non-flowing abandoned wells may also present a threat to the resource by providing a conduit for migration of contaminated runoff directly into sources of drinking water. The goal of the St. Johns River Water Management District's (SJRWMD) abandoned artesian well plugging program is to assure the continued availability of groundwater resources by detecting, evaluating, and controlling abandoned artesian wells. The program seeks, and is designed to actively encourage. public participation in detecting problem wells. Control and remediation of abandoned wells is achieved by sharing plugging costs with other governmental entities and well owners.

In general terms, the process of permanently plugging an abandoned well involves a site visit and well inventory, including installation of a temporary plug where possible, correspondence to formalize participation, geophysical logging of the well, and permanent well abandonment by a

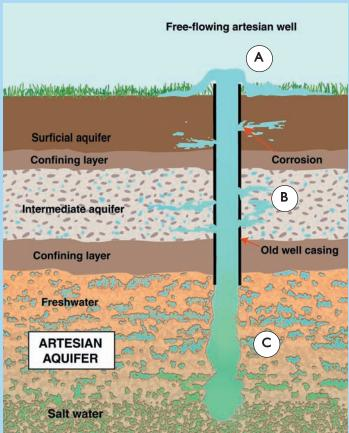


Figure I. This well schematic illustrates several problems which may be associated with abandoned artesian wells, including (A) uncontrolled (continuous) flow at the surface, (B) leakage below the surface into the surficial and intermediate aquifers, and (C) intraaquifer flow in the artesian aquifer where water of lesser quality moves upward and contaminates the freshwater in the upper portion of the same aquifer.

This document was prepared to comply with the requirements of Section 373.207, **Florida Statutes** (1991). It is the fourteenth annual report on the inventory of abandoned artesian wells in the St. Johns River Management District and on the work plan for controlling or plugging inventoried wells. This report covers the fiscal year October 1, 1996, through September 30, 1997.



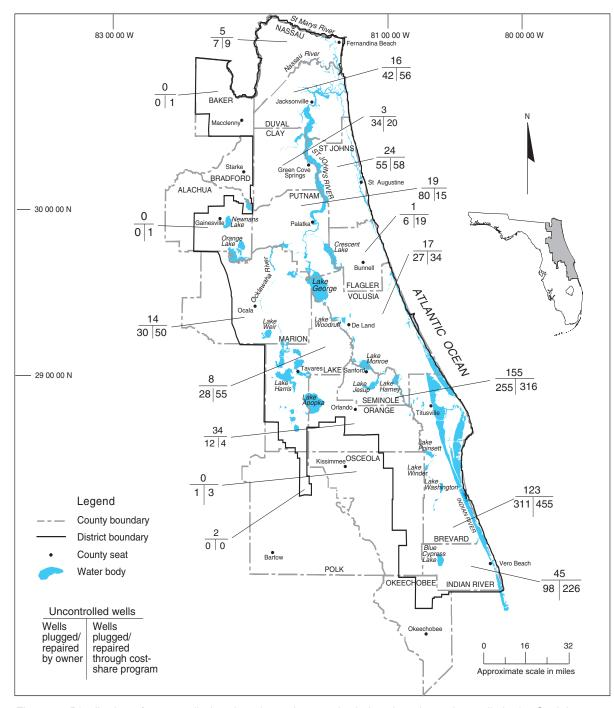


Figure 2. Distribution of uncontrolled and unplugged or repaired abandoned artesian wells in the St. Johns River Water Management District

licensed well driller under contract to SJRWMD. All steps in this process are essentially ongoing, with new wells being inventoried as existing wells are being geophysically logged and other wells are being plugged by pumping cement into the entire well bore. The program provides direct intervention to halt and/or prevent the waste of water resources.

In addition to water conservation, other benefits derived from the program include



County	Number of Wells Plugged	Number of Wells Repaired	Total Estimated Maximum Potential Flow (mgd)
Alachua	0		0
Baker	0		0
Bradford	0		0
Brevard	29		7.77
Clay	11		1.76
Duval	3		1.86
Flagler	0		0.00
Indian River	19	2	9.86
Lake	1		0.10
Marion	1		0.22
Nassau	0		0.08
Okeechobee	0		0
Orange	0		0
Osceola	0		0
Polk	0		0
Putnam	2		0.11
St. Johns	5	3	2.38
Seminole	29		2.49
Volusia	0		0
Total	100	5	26.55

Note: Blank cells indicate zero. Any mathematical inaccurancy is due to rounding down. Table 1. Wells plugged or repaired by the St. Johns River Water Management District during fiscal year 1996–97

public outreach, hydrogeologic data collected as part of our well inventory process, and the public health and welfare perspective of not allowing these wells to go unnoticed and unattended. The program provides a direct economic incentive for reporting and plugging these wells. Without this program, a great many abandoned wells would not be properly addressed, as they can be partially concealed and forgotten.

COOPERATOR (reimbursement percentage)	TOTAL COST	COOPERATOR COST
Clay County (50)	\$ 6,197	\$ 3,098
Indian River County (50)	19,067	9,533
Brevard County (50)	19,320	9,660
City of Jacksonville (50)	15,886	7,943
City of Jacksonville Utilities (75)	19,145	14,358
Seminole County (50)	49,414	24,707
ASCS/Farm Service Agency (75)	10,874	8,156
Individual (various)	109,661	38,043
SJRWMD (100)	96,623	NA
Total	\$ 346,187	\$115,498

Table 2. Cost-share funding during fiscal year 1996–97, by cooperator

## 1997 Results

In fiscal year 1996–97, a total of 105 wells were plugged or repaired, saving an estimated maximum potential flow of 26.55 million gallons per day (mgd) of water (Table 1). Plugging or repairing wells through the SJRWMD program has saved an estimated maximum potential flow of 336 mgd of water from 1976 through September 1997.

Total contractual costs for the well plugging program in fiscal year 1996–97 were \$346,187, or \$3,297 per well (based on 105 wells). Reimbursement revenue from county and individual cost-share cooperators accounted for \$115,498 of the total contractual costs of well plugging (Table 2).

As of September 30, 1997, the cumulative number of artesian wells identified under the abandoned artesian well plugging program was 2,774 (Figure 2). Of this total, 466 need to be permanently controlled, 1,322 have been permanently plugged or repaired through the SJRWMD cost-share program, and 986 have been plugged or repaired by the well owners. A summary of the wells which are on the District inventory of wells under investigation to be permanently abandoned is presented in Table 3. These wells have been temporarily controlled whenever possible.



County	Number of Wells in Inventory
Alachua	0
Baker	0
Bradford	0
Brevard	123
Clay	3
Duval	16
Flagler	1
Indian River	45
Lake	8
Marion	14
Nassau	5
Okeechobee	0
Orange	34
Osceola	0
Polk	2
Putnam	19
St. Johns	24
Seminole	155
Volusia	17
Total	466

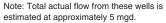


Table 3. Inventory of wells under investigation to be permanently abandoned as of September 30, 1997



## **SUMMARY** The program is responsible for

plugging a

substantial number of wells each year. At the same time, significant numbers of new abandoned artesian wells continue to be reported. Two factors contribute to the increase in abandoned wells: Florida's pattern of rapidly changing land use, and water well obsolescence. Changes in land use, specifically the large-scale conversion of agricultural lands to other uses, are often accompanied by the improper abandonment of water wells. Water well obsolescence typically results from the corrosion of metallic well casings. Both factors can be expected to continue in the foreseeable future, making it likely that it will be necessary for SJRWMD to continue programs to control abandoned wells.

End note: The number of wells and the flow calculations presented in these annual reports may not correlate between years. Any discrepancies are related to (1) improvements in estimating flow rates (more wells have been measured) or (2) minor corrections to the database.



The primary goal of Florida's water management districts is the protection of water resources. Their mission is to manage water resources to ensure the continued availability of those resources, while maximizing environmental and economic benefits. This is accomplished through regulation of consumptive uses; providing assistance to federal, state and local governments; operation and maintenance of control works; land acquisition and management; and applied research.

For additional information or specific data, contact the following:

St. Johns River Water Management District P.O. Box 1429, Palatka, FL 32178-1429 Internet site: http://sjr.state.fl.us (800) 741-WELL (9355)